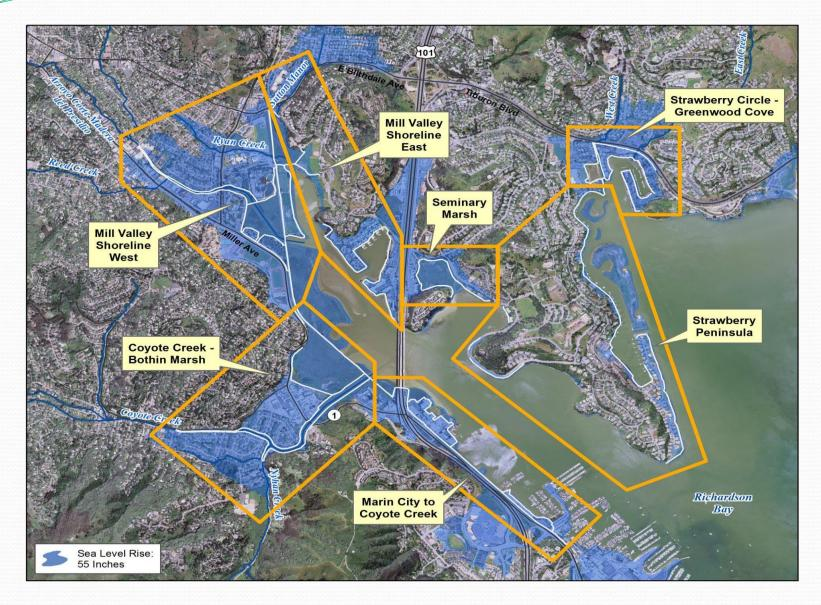
#### Southern Marin - Mill Valley to Sausalito



Seadrift

# This map was developed for planning and discussion purposes. The County of Marin is not responsible or liable for use of this map beyond its intended 0.25 0.5

#### **Exposed Assets**

- 1 Seadrift Lagoon
- 2 Seadrift Beach
- 3 California Coastal Trail
- 4 State Highway 1
- 5 Walla Vista Walkway
- Residential Development (serviced by individual, on-site wastewater systems)
- 7 Bolinas Lagoon
- 8 Inlet/Outlet Valves to Seadrift Lagoon
- 9 Boat Launch
- 10 Bulkhead (10-20')
- Sensitive Nesting Habitat Preserve (Dunes)

Sea Level Rise (SLR) Scenarios

Baseline No SLR/ No Storm

25 cm (0'10")SLR w/ Annual Storm

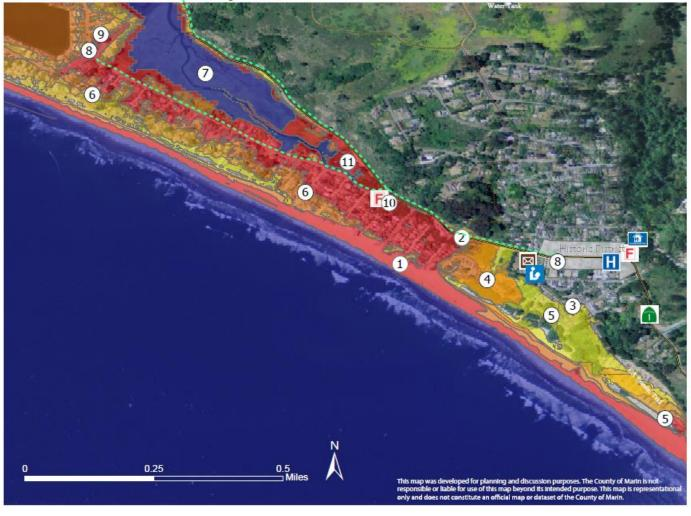
25 cm (0'10") SLR w/ 20 year Storm

50 cm (1'8") SLR w/ 20 year Storm

100 cm (3'3") SLR w/ 100 year Storm

200 cm (6'6") SLR w/ 100 year Storm

Stinson Beach

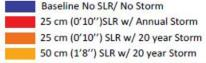


#### **Exposed Assets**

- (1) Stinson Beach
- (2) State Highway 1
- (3) California Coastal Trail
- (4) Picnic Area
- (5) Stinson Beach Parking Lots
- Commercial/Residential Development
- (7) Bolinas Lagoon
- (8) Tsunami Evacuation Route
- (9) Emergency Generator
- (10) Fire Station
- (11) Water District Office

Additional Natural Resources include Steelhead Trout habitat, Harbor Seal Haul Outs, Brown Pelican Roosting Sites, Wetlands


#### Sea Level Rise (SLR) Scenarios




100 cm (3'3") SLR w/ 100 year Storm

200 cm (6'6") SLR w/ 100 year Storm

#### **Properties Exposed**



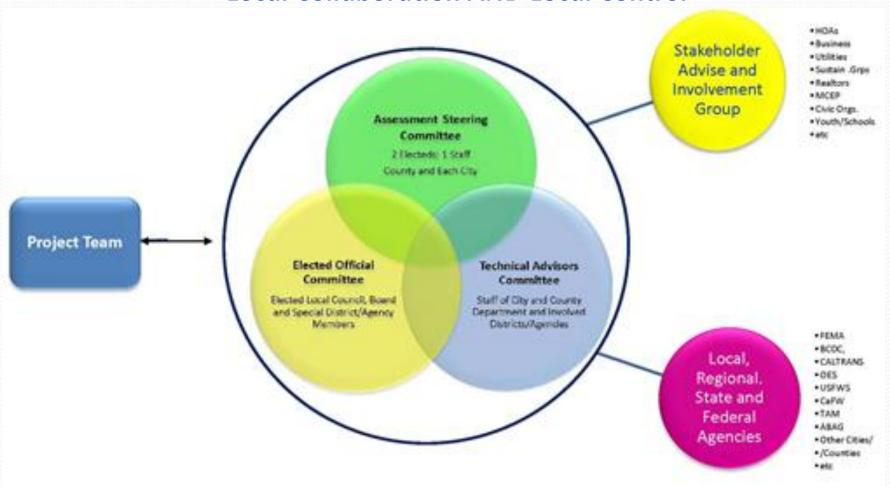
### December 3, 2014 - Mill Valley



### December 3, 2014 - Mill Valley

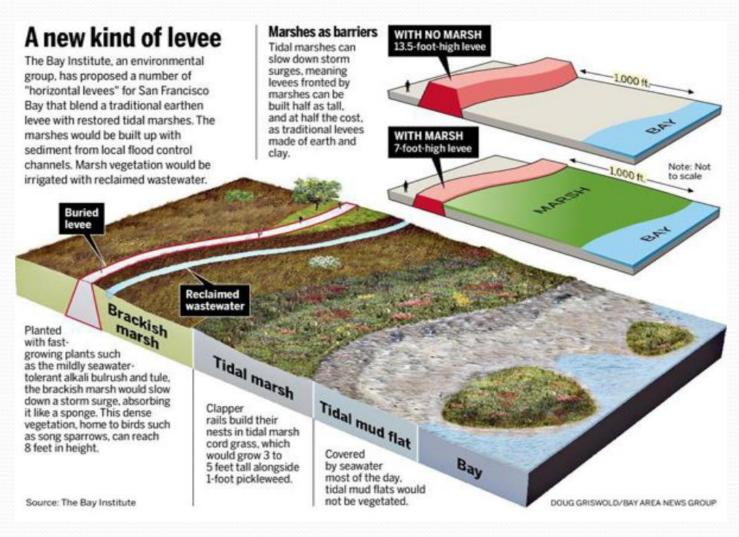


### Very Preliminary Draft Governance Framework – Marin SLR Study Local Collaboration AND Local Control



Draft Marin Countywide Vulnerability Assessment Organizational Framework

### Horizontal ("Natural") Levee



## Bothin Marsh Natural Levee Prototype Site



#### Tam High SLR Adaptation Game





### THE GAME OF FLOODS Marin Usland



**PREPARATIONS** 

Managed Retreat

Accomodate Water

Floodable Buildings

Hard Engineering

SSSSSSSSS I EIO

Soft Engineering

### www.MarinSLR.org



Photo Credit: Dianne Arrigoni

Community Development Agency