

Southern California's Vulnerability to Climate Change

October 20, 2011

Tony Haymet
Director

Thanks to Dr. Dan Cayan, Scripps Oceanography
Sponsors: California Energy Commission, NOAA RISA program,
USGS, DoE, California Department of Water Resources

There is a high likelihood of substantial climate change in CA "Mediterranean" regions

This pending change, coupled with population increase, land use, and other forces, places an imperative to measure, understand, plan for, and adapt to

climate change impacts across the California
landscape




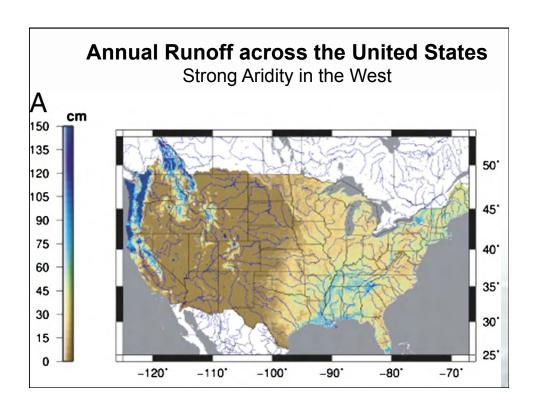
Outline

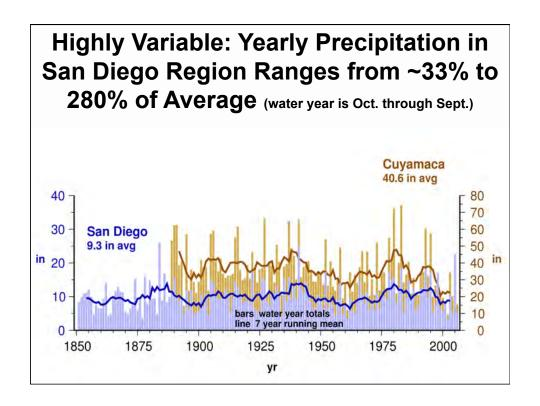
- Temperature
- Rainfall
- Snow versus rain
- Wildfires
- Sea level rise
- Southern California Beach industry
- (SF Bay and Delta system)
- Water supply

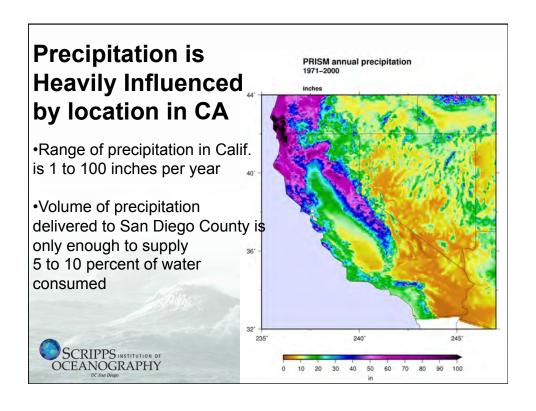












Best Projections of Climate change impacts on California

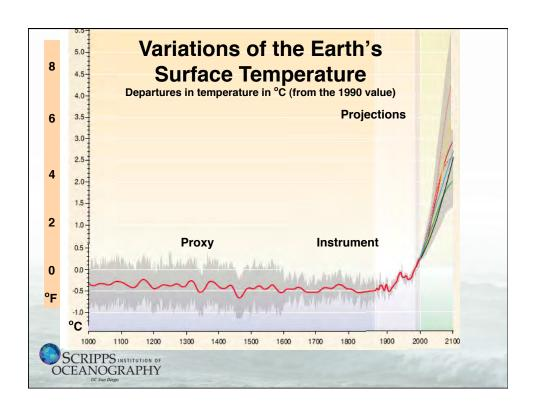
warmer ?— yes, almost certainly drier ?— maybe

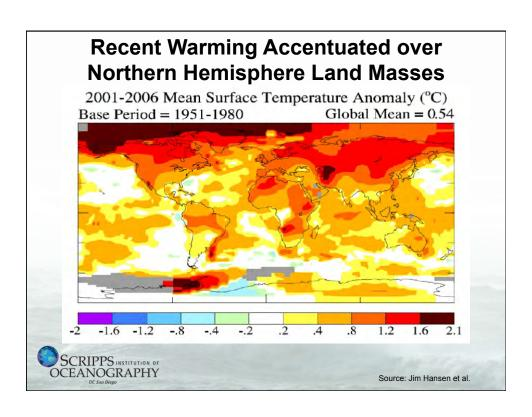
(not "predictions"; these are our best engineering estimates so we can invest our infrastructure funds as wisely as possible)

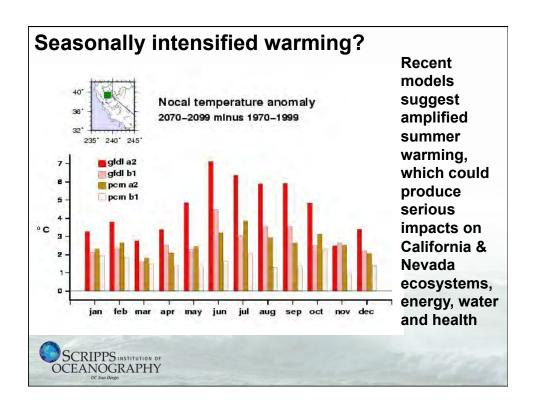


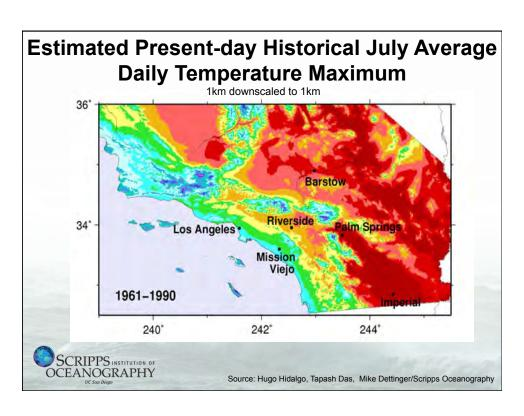
Now, six quick graphs on precipitation

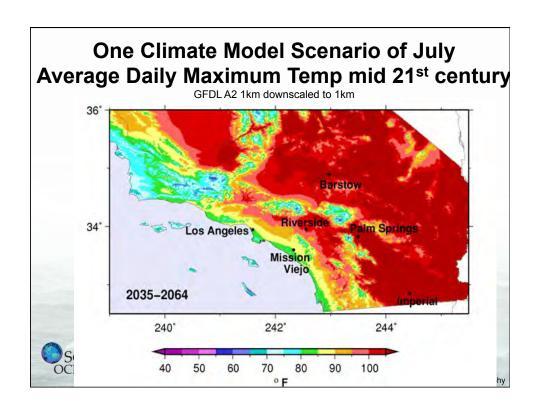
Rain versus Snow: what happens if we get warming of 3 Degrees C? FRACTION OF ANNUAL PRECIPITATION FALLING IN THE DAILY TEMPERATURE RANGE: -3C < Tavg < 0C [from 1950-1999 VIC 1/8-degree INPUT DATA] Landscapes of the western United States, such as the west slope of the Sierra Nevada, have a significant fraction of their water budget falling in a temperature zone that is vulnerable to climate warming. 90°W Less vulnegable 0.25 FRACTION SCRIPPS INSTITUTION OF OCEANOGRAPHY Computed by Mike Dettinger from gridded historical US weather data (from Bates et al, 2006 WRR)

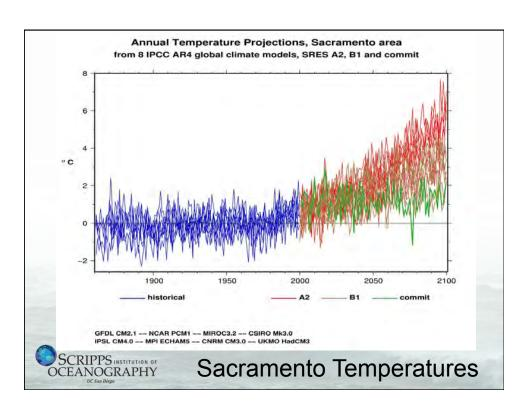


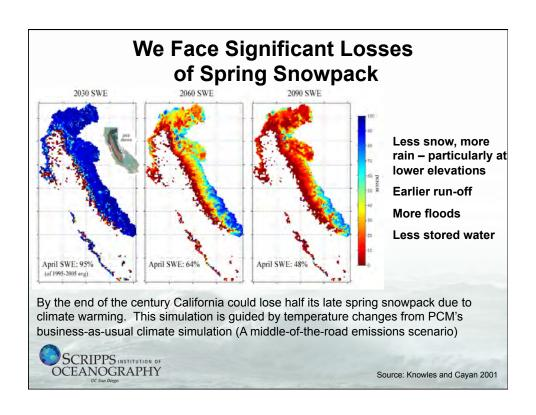




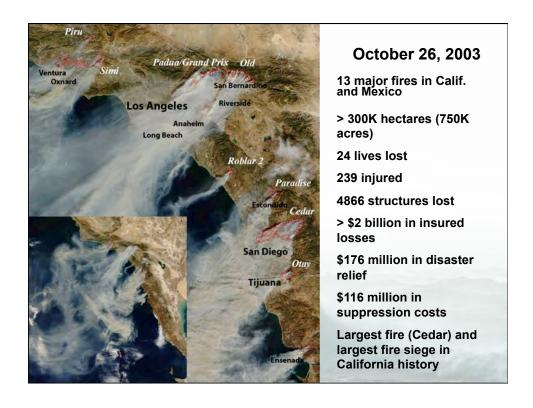


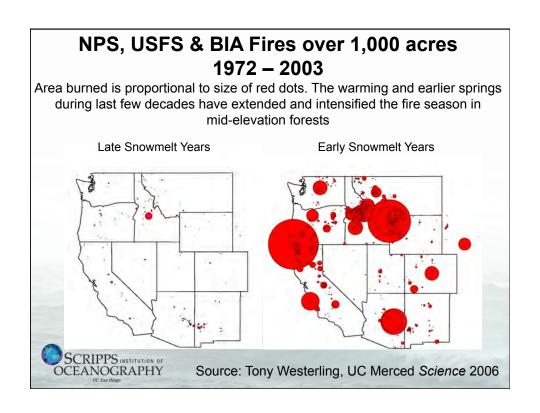


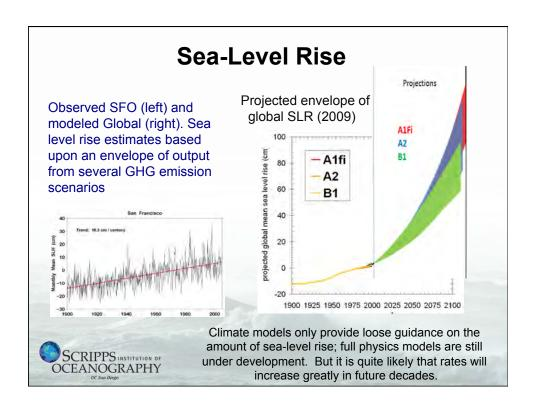




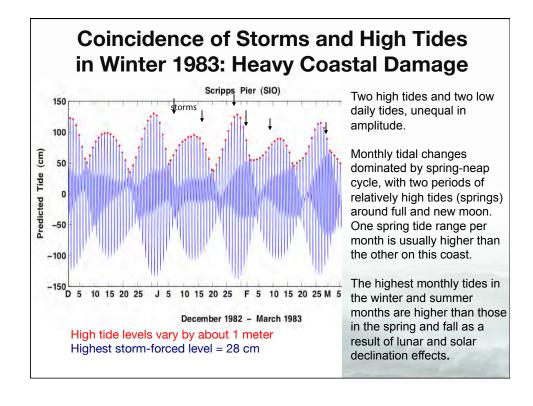












Beach industry in California

- A huge industry that brings in a lot of money
- In 1998, CA beaches brought \$14B in direct revenue California beaches alone have <u>more tourist visits than combined visits to all 346 National Park Service properties</u> including national seashores and monuments such as the Lincoln Memorial and Washington Monument.
- (King, P., 1999. The Fiscal Impact of Beaches in California, Public Research Institute, San Francisco State University, Report, 29 pp.)



24

California beaches: adapting to sea level rise

Difficult choices...

Armor the beaches?



Malibu, Broad Beach



Sand replenishment?



Goleta Beach, Santa Barbara

http://coastalcare.org/2010/07/goleta-beach-California

The Impacts of Sea-Level Rise on the California Coast

"In an analysis prepared for three California state agencies, the Pacific Institute estimates that 480,000 people; a wide range of critical infrastructure; vast areas of wetlands and other natural ecosystems; and nearly \$100 billion in property along the California coast are at increased risk from flooding from a 1.4-meter sea-level rise – if no adaptation actions are taken."

"Approximately 1,100 miles of new or modified coastal protection structures – such as dikes and dunes, seawalls, and bulkheads – are needed on the Pacific Coast and San Francisco Bay to protect against coastal flooding from a 1.4 m sea-level rise. The cost of building new or upgrading existing structures is estimated to be at least \$14 billion (in year 2000 dollars), with an additional \$1.4 billion per year in maintenance costs. "

"An overwhelming two-thirds of that property is concentrated on San Francisco Bay."

Populations and critical infrastructure at risk are shown in detailed maps prepared by the Pacific Institute (and available at http://www.pacinst.org/reports/sea_level_rise/maps/). "

Pacific Institute Report commissioned by the Ocean Protection Council, the Public Interest Research Program of the California Energy Commission, and the California Department of Transportation

http://www.pacinst.org/press_center/press_releases/sea_level_rise_3_11_09.html



Summary

Vulnerabilities in Southern California to climate changes include:

- · warmer temperature
- reductions to precipitation and extended drought
- · change in mix of snow and rain
- sea level rise

Reasons for concern are adverse effects upon:

- · water supply and demand
- ecosystems
- wildfire
- energy demand (air conditioning) and energy supply
- · human health
- · agriculture
- beaches, coastal property, infrastructure, recreation



Conclusions

Weather, natural climate variability, and human-caused climate climate change are all drive climate impacts in California.

Need no-regrets strategy to shield our region from impacts:

- · periodically assess vulnerabilities at regional and local levels
- understand key processes
- monitor the environment and the systems that may be affected
- develop a knowledgeable and networked community of scientists, policy experts and decision makers.

Understanding the climate and its impacts is not enough--an equal challenge is solving the many societal and institutional barriers to adaptation to climate change



Adaptation – the question is not whether, but how soon, & how costly?